


Kids Activity Pack EUROPE



www.archiboldclutterbuck.co.uk

©The Worldly Adventures of Archibold Clutterbuck & Friends

EUROPE

WELCOME TO THIS ACTIVITY PACK ADVENTURER!

There is so much to do amongst these very pages. Print this pack out and dive into activities, quizzes and puzzles galore. Don't forget to let us know how you get on over on our Instagram @archiboldclutterbuck.

Good luck adventurers!



CARRY ON THE ADVENTURE WITH ARCHIE...

Our FREE to use georaphy education website is aimed at 7-11 year olds or any child with a passion for the world. You'll find lots of information, quizzes, illustrations and downloads throughout, helping your kids to become true Worldly Adventurers just like Archie!

www.archiboldclutterbuck.co.uk

We also have lots more fun downloadable activity packs on all our core subjects inlouding the 7 Continents, 5 Oceans and Endagandered Animals over on our website.

Visit our online shop today to grab yours and other amazing resources such as World Maps, Geogprahy Posters and Explorer Journals!



COLOUR ME IN!

Colour in the incredible St Basil's Cathedral. It's a very colourful building so make sure to look at some pictures for inspiration

When you're finished cut them out and stick them up on your wall or add them to a scrapbook


ST BASILS CATHEDRAL



COLOUR ME IN!

Colour in these icons of Europe!

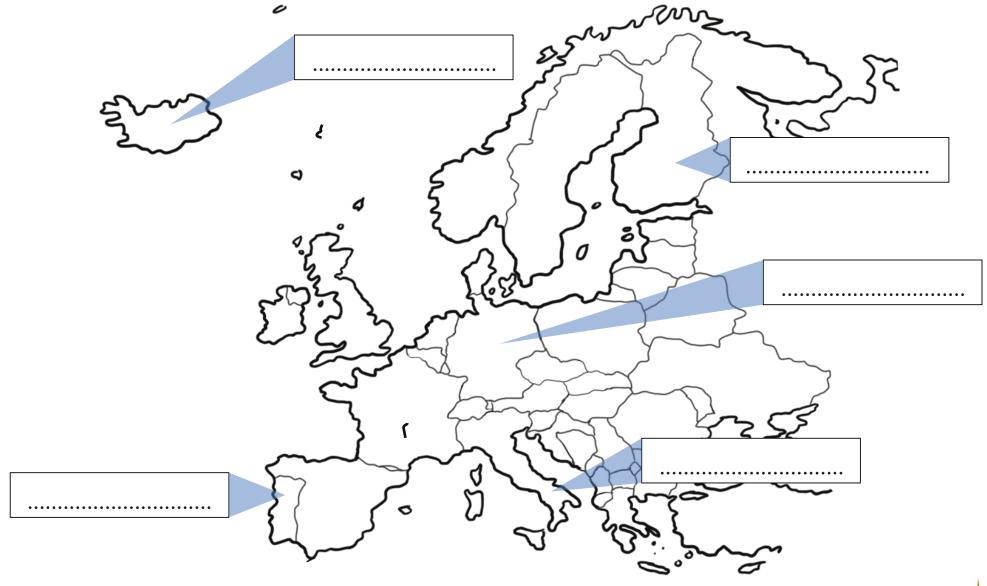
When you're finished cut them out and stick them up on your wall or add them to a scrapbook



NAME THE COUNTRIES

Name the 5 countries labeled on this map of Europe.

Check a world map if you're unsure.





DRAW THE ANIMALS

Take a look at the animals on the left. Work out where they live and then draw them in the boxes below.

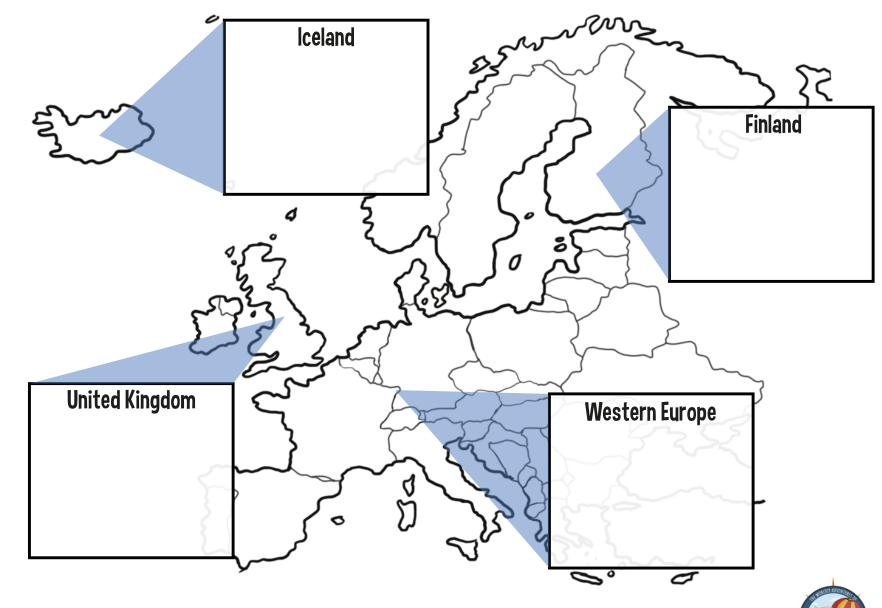
LONG EARED BAT

Check our Europe page on our website for clues.

REINDEER

WOLVERINE

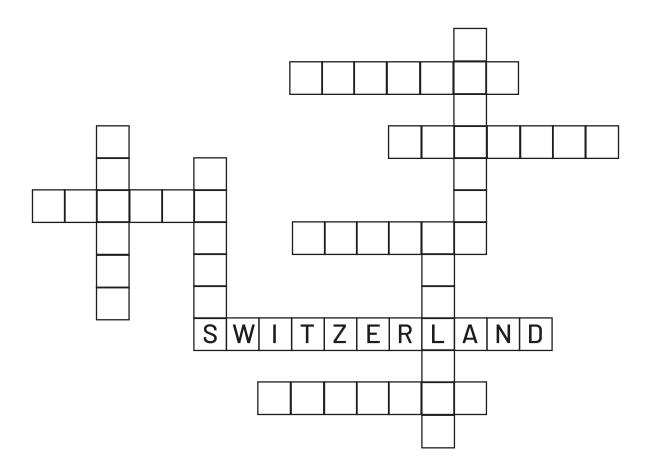
HEDGEHOG



CROSSWORD

There are 10 European countries listed below. Can you fit them into the correct boxes in this challenging crossword?

We've added SWITZERLAND to give you a head start.



Countries to fit into the Crossword

AUSTRIA ESTONIA NORWAY SWITZERLAND
BELGIUM ICELAND RUSSIA
CYPRUS IRELAND SERBIA



WORDSEARCH

There are 10 famous cities from Europe hidden in the wordsearch below. Can you find them all?

Take a look at the list at the bottom for all cities to find!

R	E	1	1	S	В	0	N	В	G	Н	J	ı	1	Т	R	W	R	6
G	K	P	<u> </u>	E	R	V	U	_	E	 F	Р	<u> </u>	<u>'</u> Ү	C		V		F
6	I.		Q		1	V	U	Α		Г	Г	ı	T	U	E	V	K	Г
R	D	F	٧	R	V	R	G	Н	M	0	S	С	0	W	M	С	L	Н
T	Q	W	В	Т	W	Е	Υ	D	Р	7	K	Ε	С	Α	Α	W	つ	Ε
Ε	Α	Т	Н	Ε	Ν	S	М	Ν	Ν	R	Н	Т	U	Н	D	S	Т	G
U	U	L	٧	Н	Т	L	L	S	G	U	Н	R	D	R	R	Q	Т	R
Υ	R	L	L	Α	М	Α	0	U	Υ	X	Υ	Α	R	K		R		Ε
S	٧	В	Ε	R	L	Ι	N	Q	G	S	Н	М	Α	С	D	W	Α	Α
L	Q	R	R	Р	М	С	D	Т	G	С	V	Α	Ι	R	٧	R	Н	Н
Α	Р	F	В	Α	S	S	0	J	R	F	G	N	N	Α	D	0	С	Α
С	С	R	Ε	Τ	F	R	N	Ε	В	Ε		R	G	Н	Н	М	٧	Ε
D	U	N	F	Z	В	Ε	В	R	K	Α	K	R	N	Н	D	Е	D	F
V	G	С	Р	Ε	Υ	Υ	Р	Z	Α	G	R	Ε	В	Р	А	Z	Q	W
В	٧	Ε	Ε	G	Ε	Т	Υ	Ε	В	В	W	٧	Н	D	Е	В	٧	S
Р	Α	R		S	M	R	С	Ε	В	Ε		Τ	G	Н	F	D	K	В
F	L	Τ	٧	Ε	F	R	F	Q	R	Н	Р	J	L	G	В	Т	Υ	Α
U	Н	Α	R	N		٧	А	С	0	Р	E	N	Н	Α	G	Ε	N	Ε

Cities to find in the wordsearch

LONDON ATHENS MADRID LISBON

PARIS COPENHAGEN MOSCOW ROME BERLIN ZAGREB



MATCH THE FLAG TO THE COUNTRY

Match the country names on the left to their flags on the right.

If you get stuck then take a look at our flag section on our website!

UNITED KINGDOM

LITHUANIA

ITALY

DENMARK

GREECE





EUROPE QUIZ

Test your knowledge with this Europe Quiz. Answers at the back of the pack.

If you're unsure of an answer then head back to our website to do some research!

- 1. What is the name of the shared currency in Europe?
- 2. How many countries are in Europe?
- A. 45
- B. 50
- C. 55
- 3. Which country is home to the Eiffel Tower?

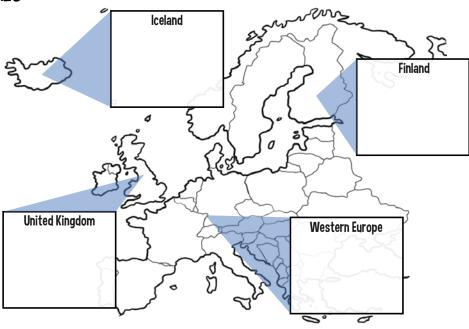
4. What is the smallest country in Europe (and the world)?

5. What item of clothing does Italy look like on a map?

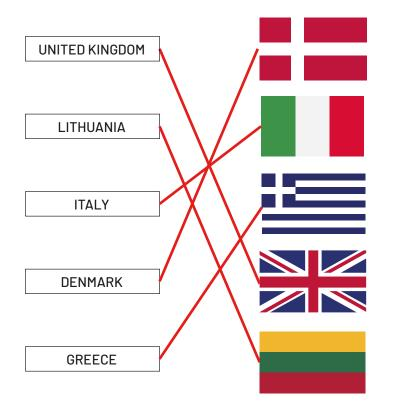


ANSWER SHEET (NO CHEATING KIDS!)

DRAW THE ANIMALS



MATCH THE FLAG TO THE COUNTRY



EUROPE QUIZ

- 1. The Euro
- 2.50
- 3. France
- 4. Vatican City
- 5. A Boot

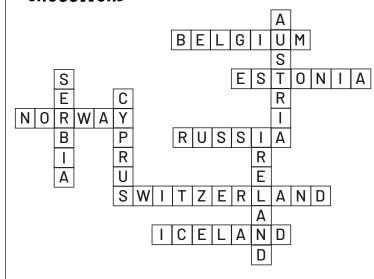


ANSWER SHEET (NO CHEATING KIDS!)

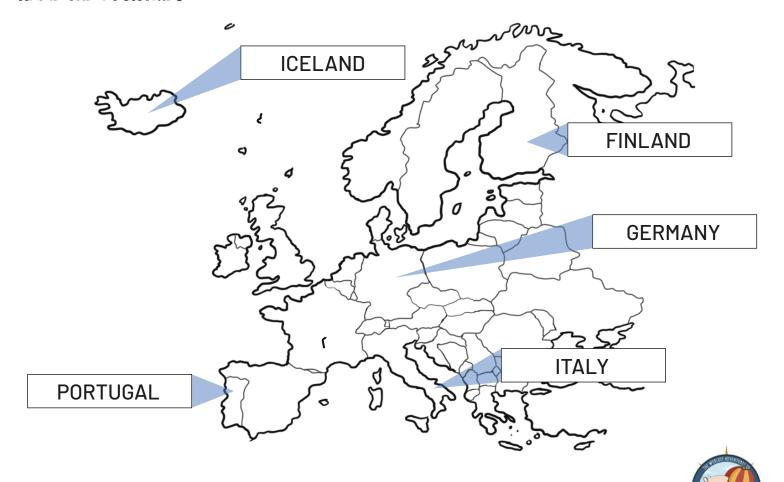
WORDSEARCH

R	Ε	L		S	В	0	Z	В	G	Η	J	1	1	Т	R	W	R	6
G	K	Р	Q	Ε	R	٧	U	Α	Ε	F	Р	I	Υ	С	Ε	٧	Κ	F
R	D	F	٧	R	٧	R	G	Н	М	0	S	С	0	W	М	С	L	Н
Т	Q	W	В	Т	W	Ε	Υ	D	Р	J	Κ	Ε	С	Α	Α	W	J	Ε
Ε	Α	Т	Н	Ε	Ν	S	М	N	N	R	Н	Т	U	Н	D	S	Τ	G
U	U	L	٧	Н	Т	L	L	S	G	U	Н	R	D	R	R	Q	Τ	R
Υ	R	L	L	Α	М	Α	0	U	Υ	Χ	Υ	Α	R	Κ	Τ	R	Ι	Ε
S	٧	В	Ε	R	L	Τ	N	Q	G	S	Н	М	Α	С	D	W	Α	Α
L	Q	R	R	Р	М	С	D	Τ	G	С	٧	Α	Ι	R	٧	R	Н	Н
Α	Р	F	В	Α	S	S	0	J	R	F	G	N	N	Α	D	0	С	Α
С	С	R	Ε	Т	F	R	Ν	Ε	В	Ε	I	R	G	Н	Н	М	٧	Ε
D	U	N	F	Z	В	Ε	В	R	Κ	Α	Κ	R	N	Н	D	Ε	D	F
٧	G	С	Р	Ε	Υ	Υ	Р	Z	Α	G	R	Ε	В	Р	Α	N	Q	W
В	V	Ε	Ε	G	Ε	Т	Υ	Ε	В	В	W	٧	Н	D	Ε	В	٧	S
Р	Α	R	Τ	S	М	R	С	Ε	В	Ε	I	Т	G	Н	F	D	K	В
F	L	Т	٧	Ε	F	R	F	Q	R	Н	Р	J	L	G	В	Т	Υ	Α
U	Н	Α	R	N	Ι	٧	Α	С	0	Р	Ε	N	Н	Α	G	Ε	N	Ε

CROSSWORD



NAME THE COUNTRIES



OUR OTHER RESOURCES

Our acclaimed Geography Resources are perfect for homeschoolers, teachers and children keen to learn more about the world!

Take a peek below and on our website for our full range including our resource collections.

www.archiboldclutterbuck.co.uk/shop



CONTINENT EXPLORER JOURNALS

Lots of pages to write and sketch in, plus there's also plenty to learn with continent facts, illustrations from around the world and a beautiful centre fold world map!



ONLY £8





GEOGRAPHICAL & POLITICAL MAPS | A1 & A2

A great way for children to learn about the countries of the world. All countries, continents and borders are laid out in a clear and easy to read format with fun illustrations from Archie's travels.



A2 GEOGRAPHY POSTERS

Decorate your childs classroom or bedroom with these fact filled A2 Geography Posters. Each poster is brimming with nuggets of information to spark your child or pupils imagination.

